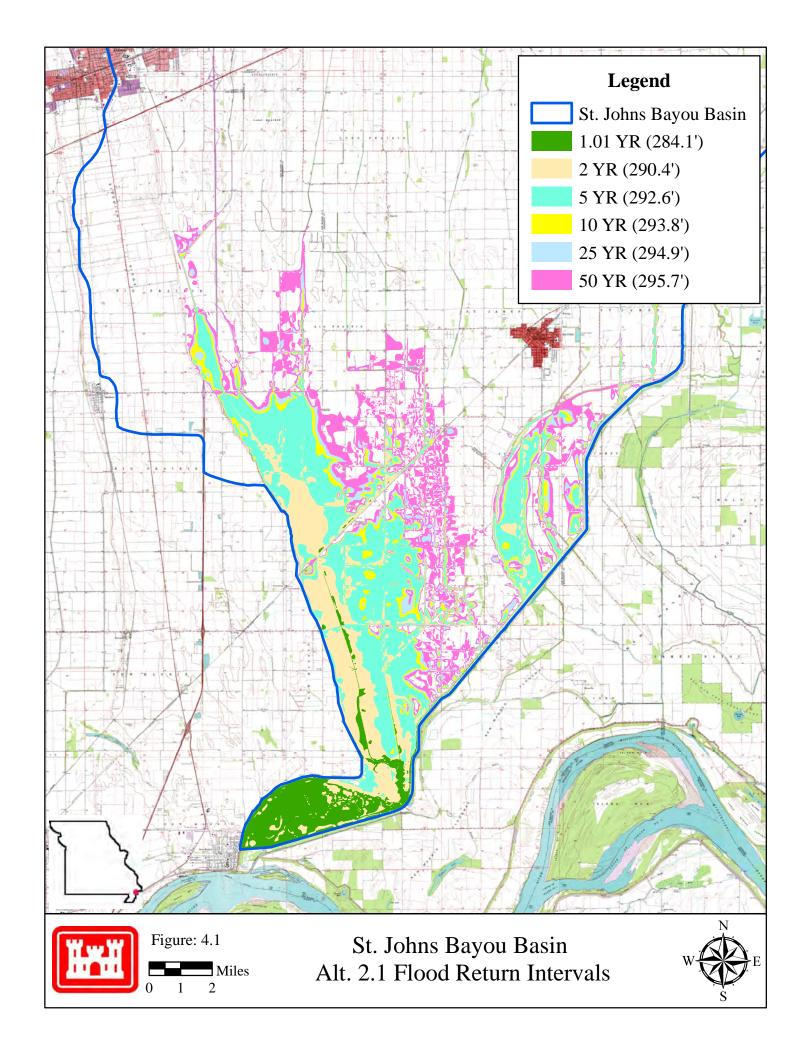
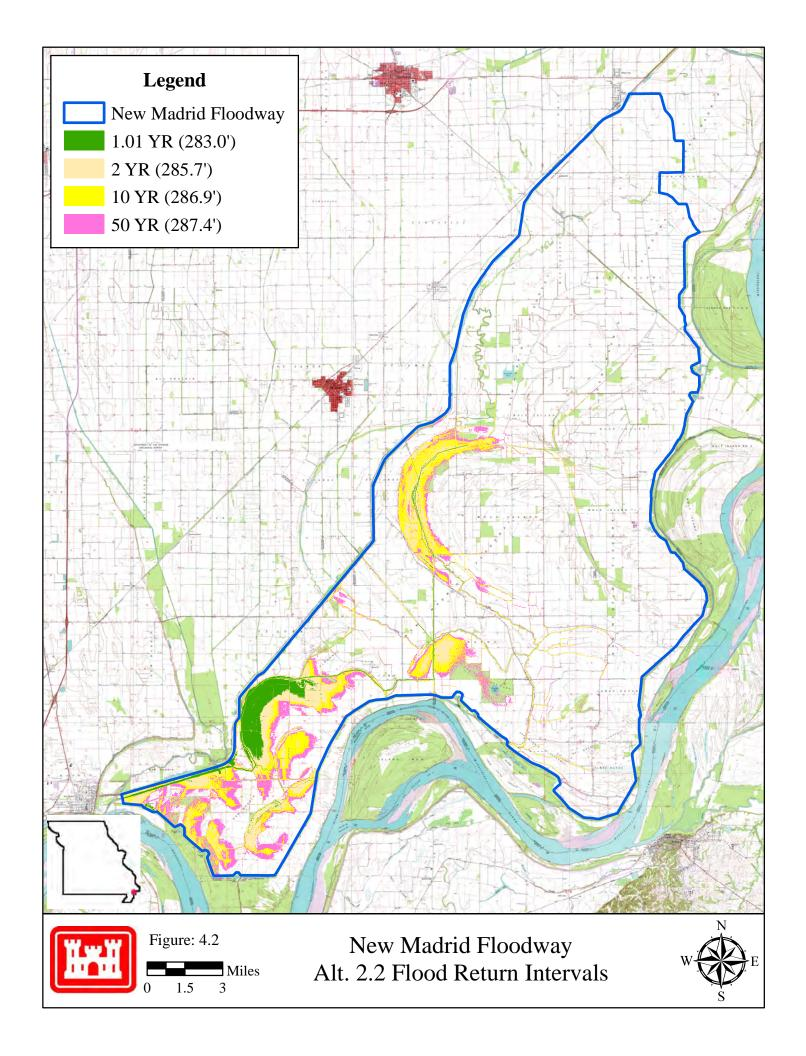
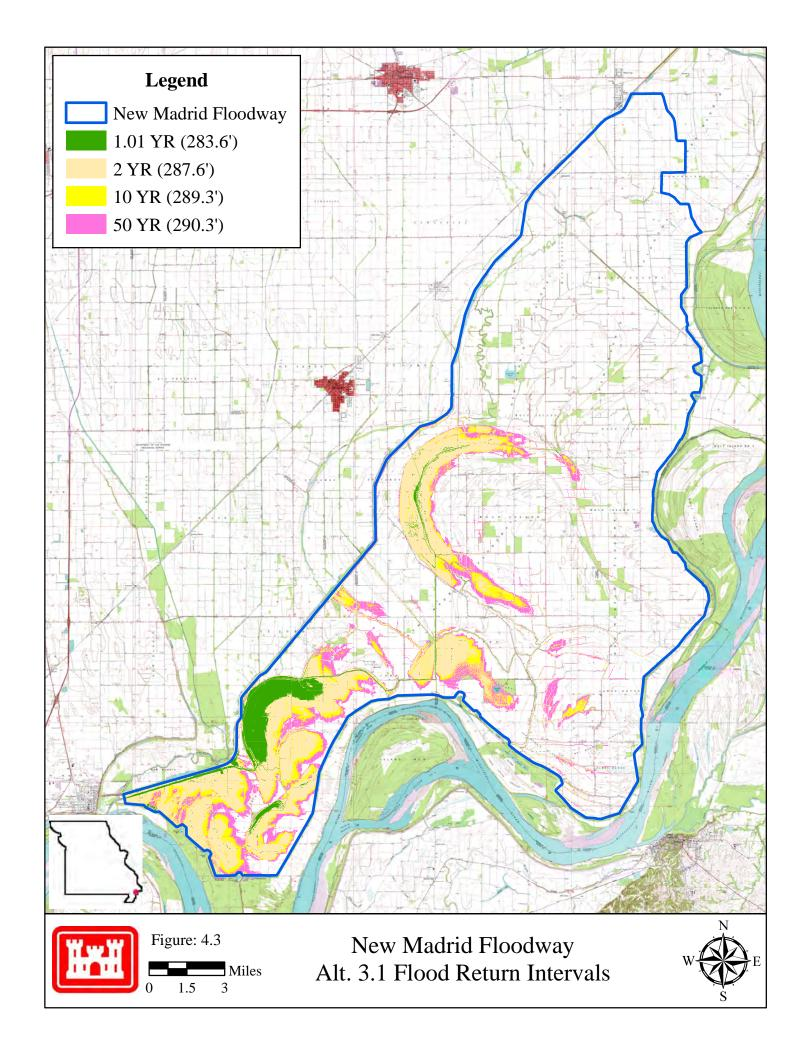


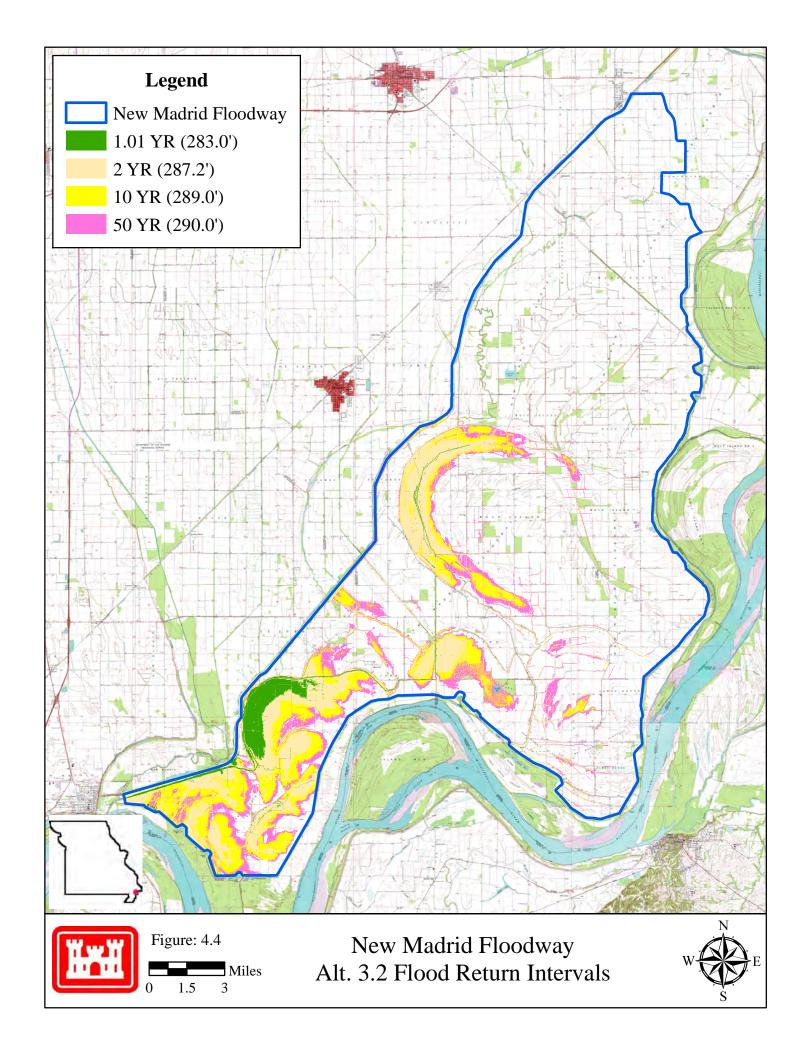


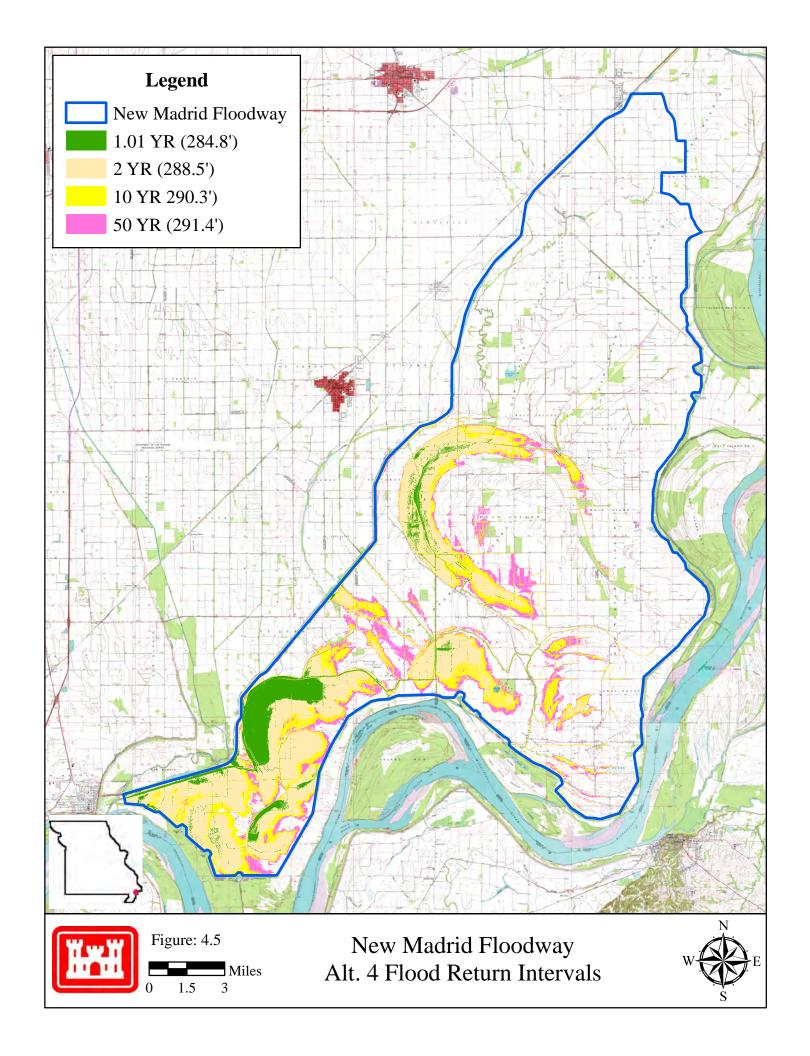
Top 150 Contributing Watersheds in the Mississippi River Basin to the Gulf of Mexico for TN (A), TP (B), and Maps Showing the Probability for Watersheds Being Placed in the Top 150 for TN (C) and TP (D) (Robertson et al. 2009)

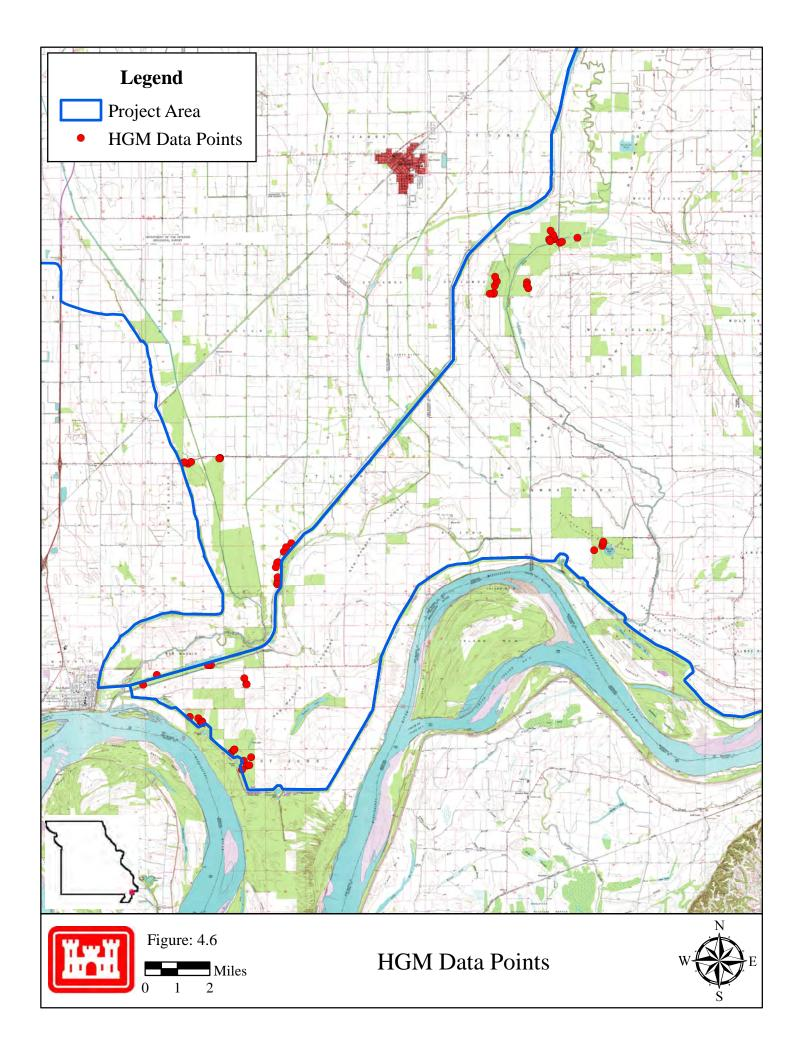












St. Johns Ditch at Henderson Mound, MO Site # 7042450 - New Madrid County

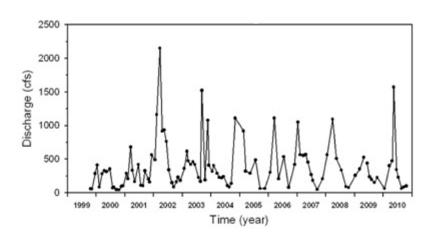
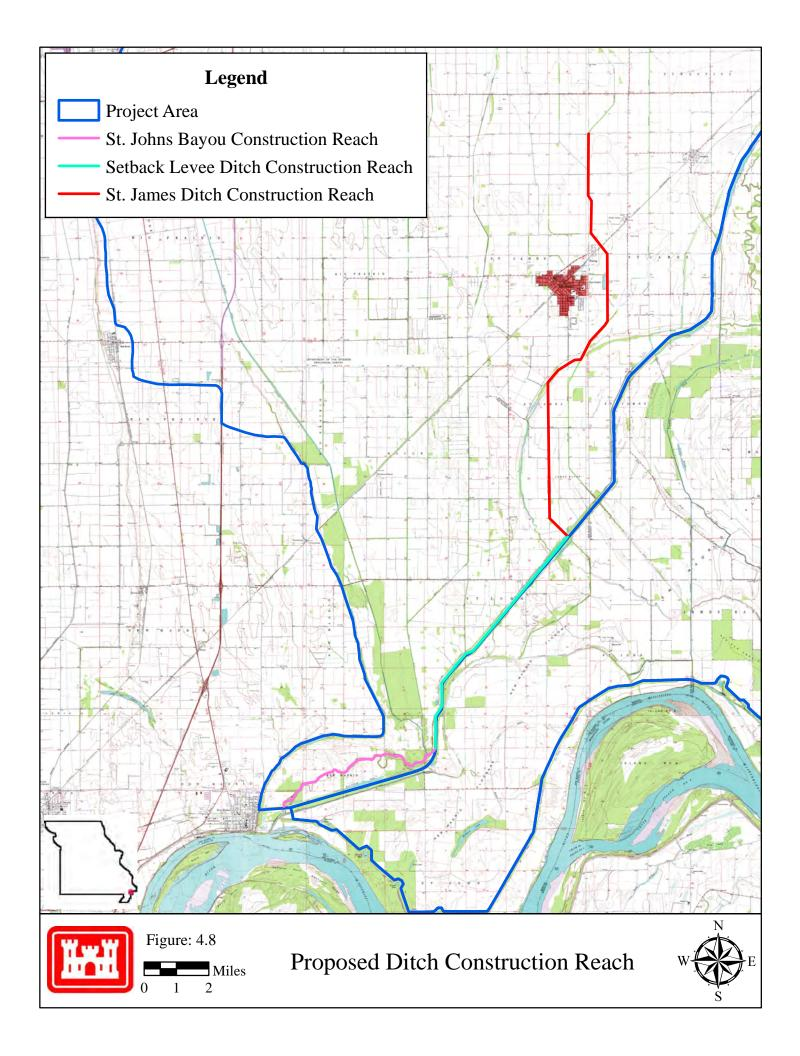
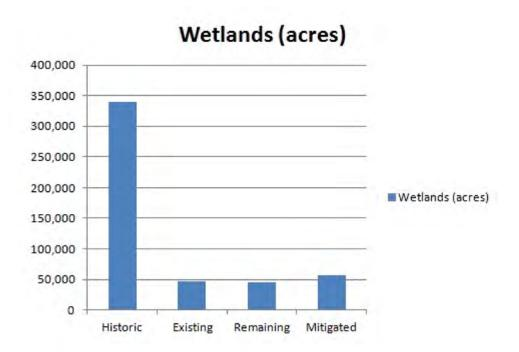




Figure: 4.7

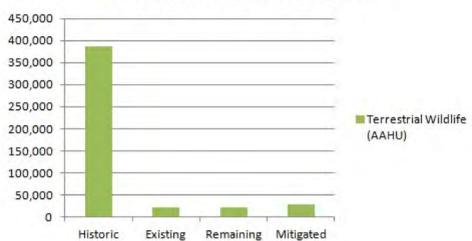
Water Discharge (cfs) from St. Johns Bayou at Henderson Mound, MO (Site #7042450)
Between 1999 and 2010



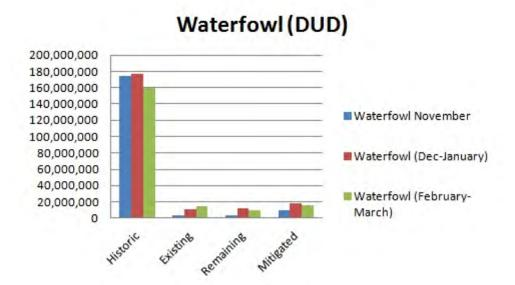




Terrestrial Wildlife (AAHU)









Shorebirds (Spring)

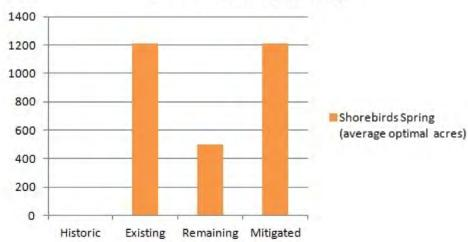
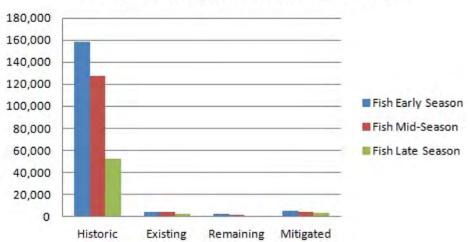


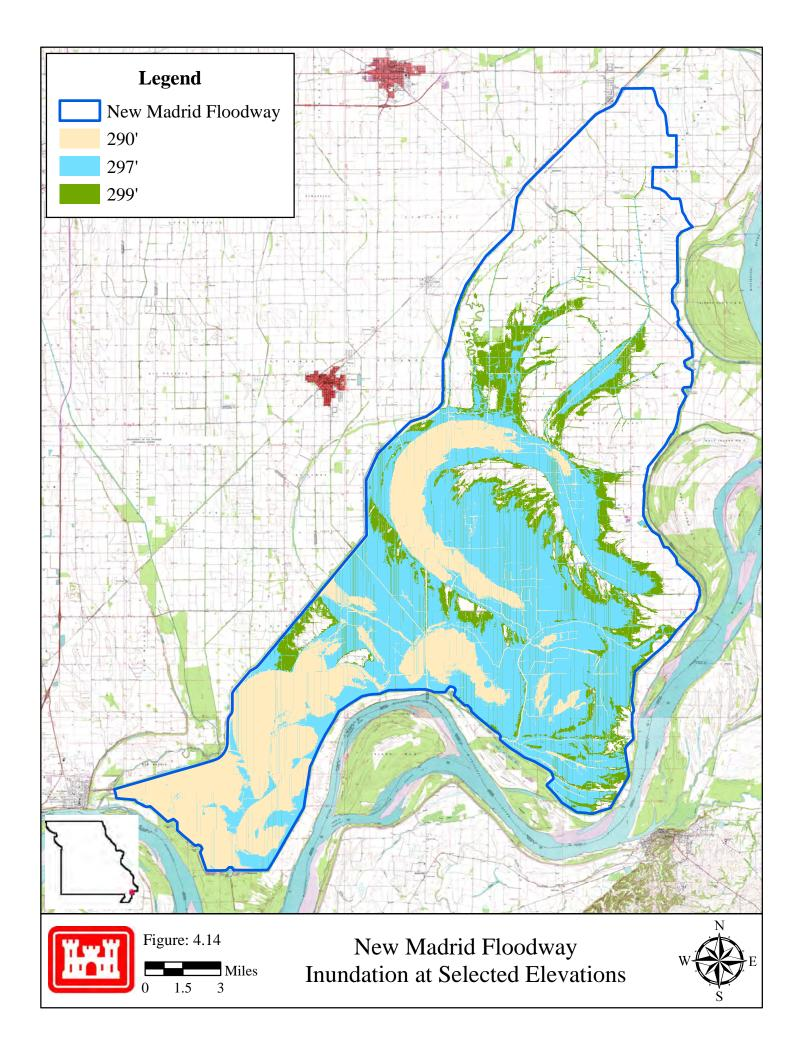


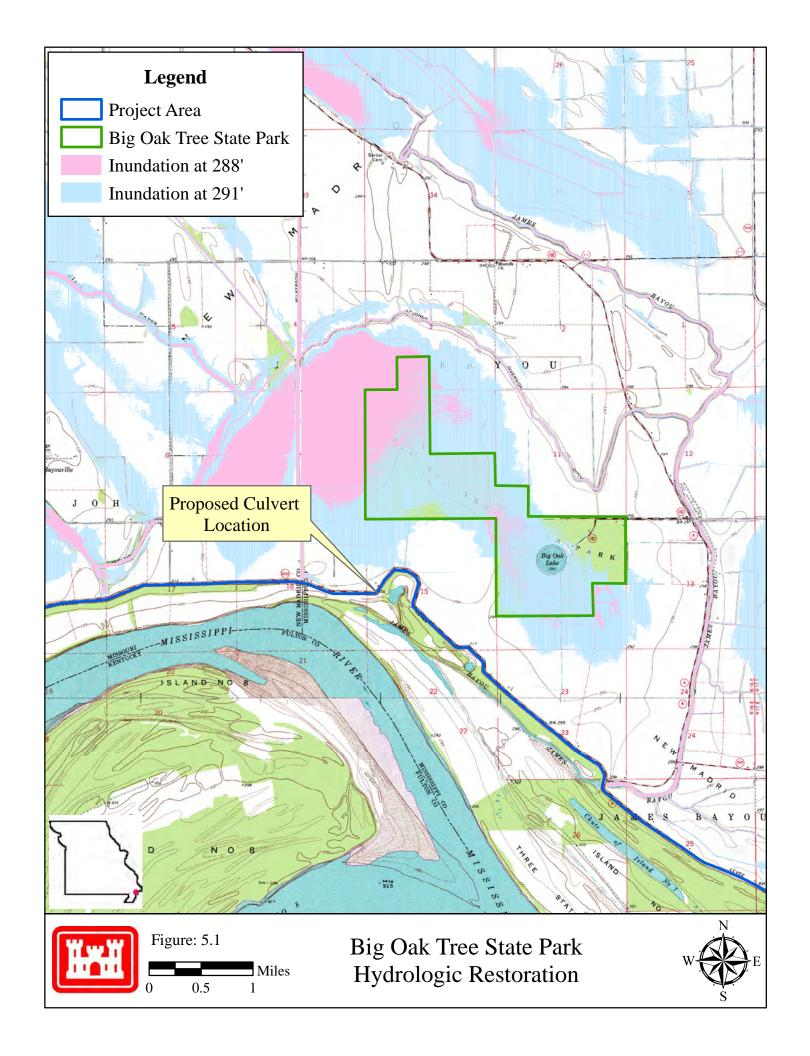
Figure: 4.12

Fish Spawning and Rearing Habitat









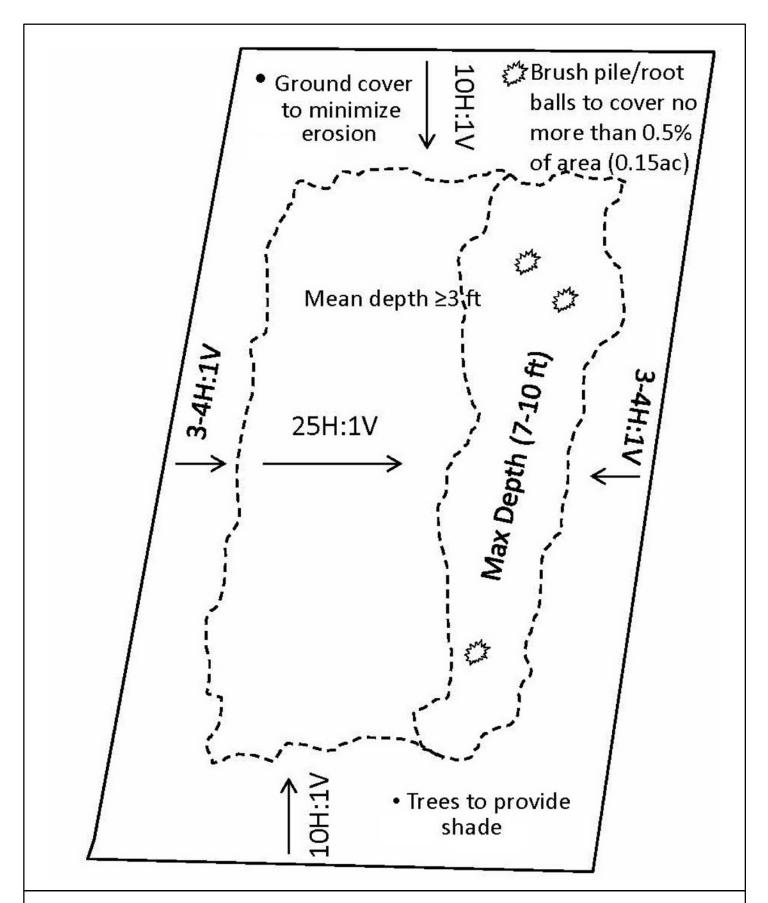
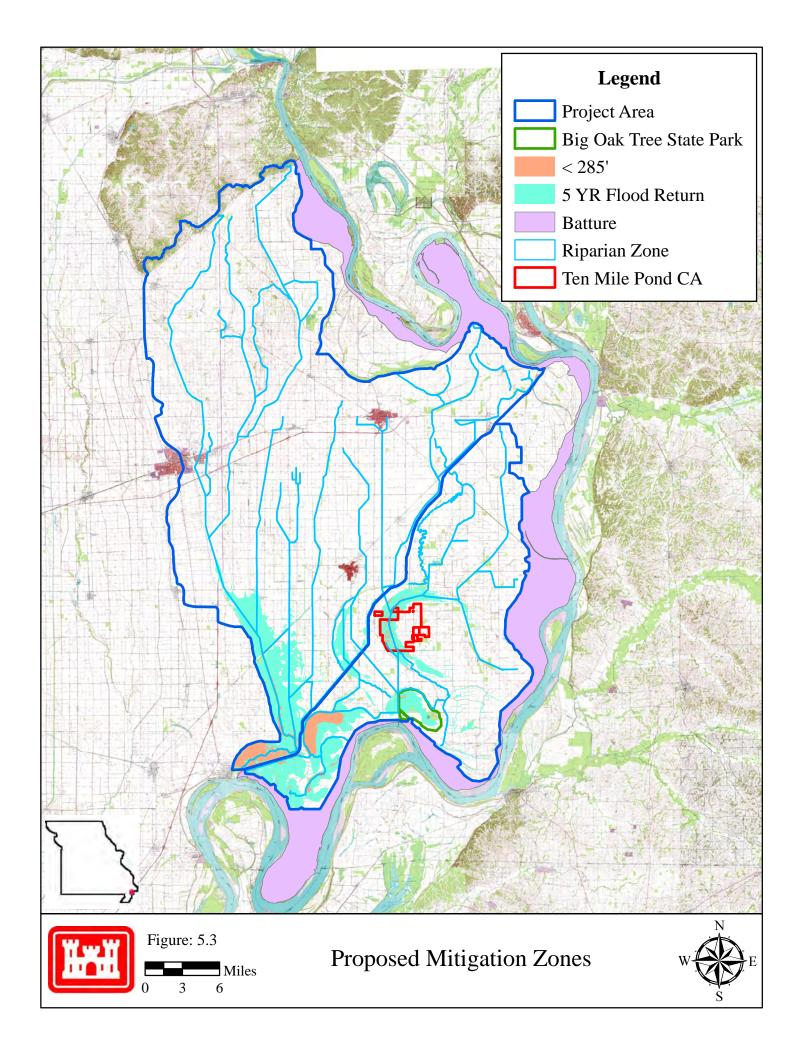
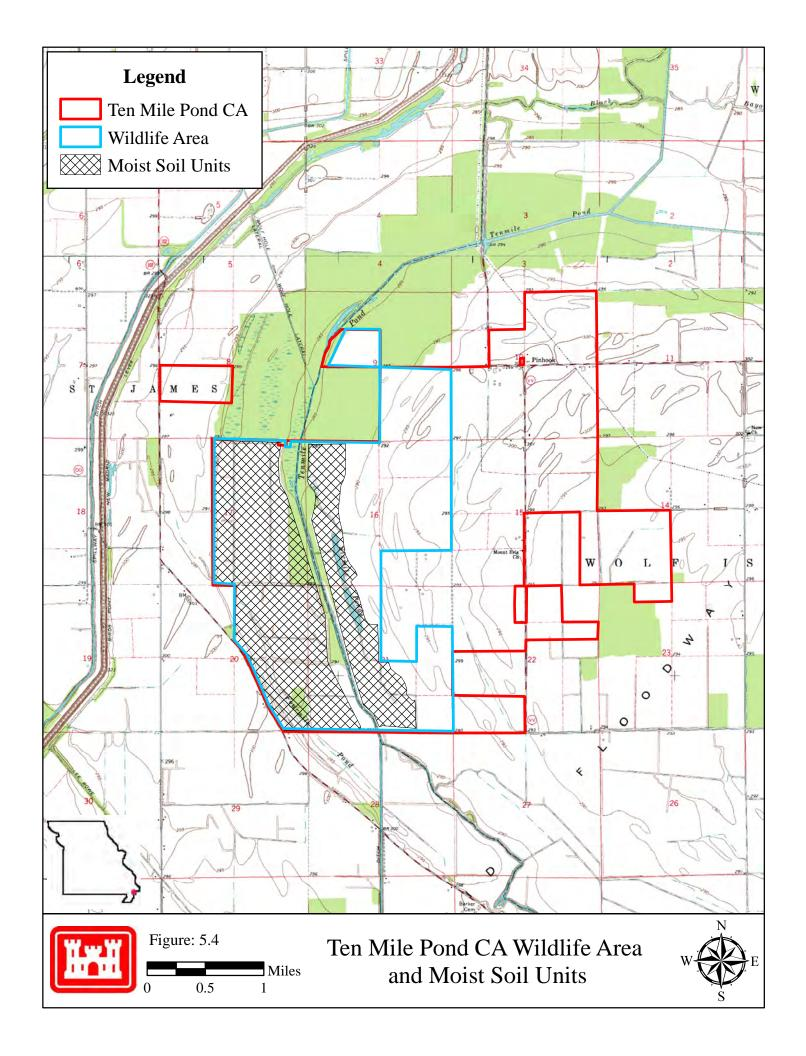
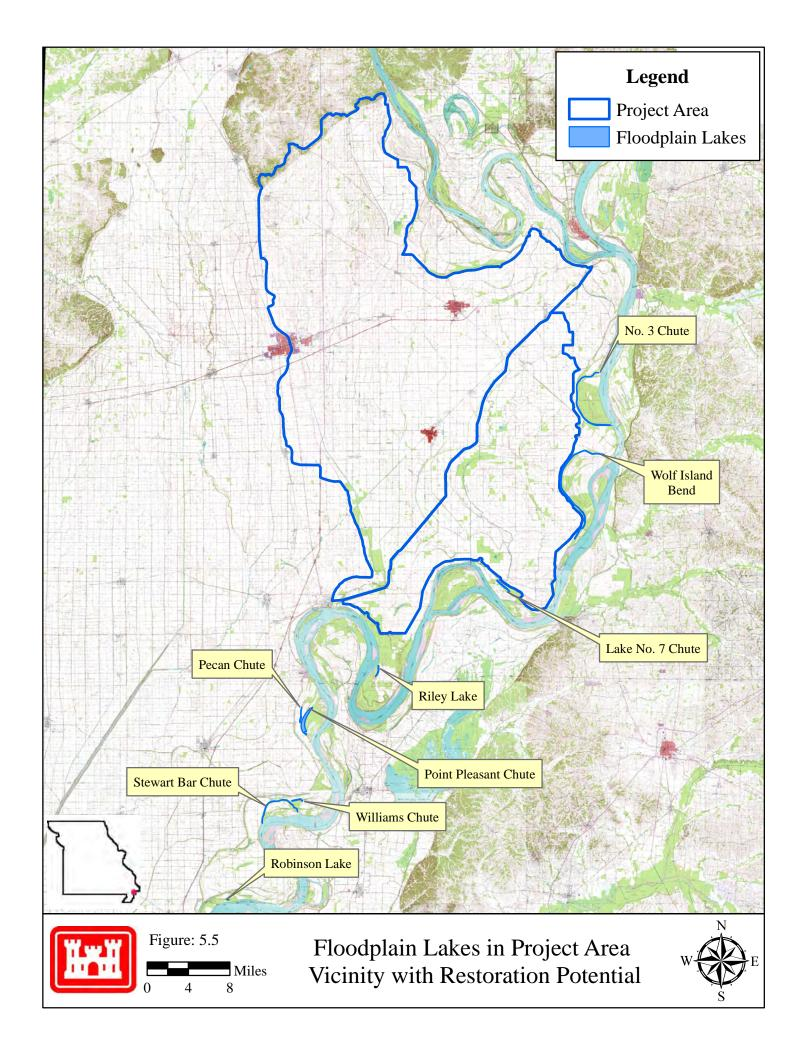




Figure: 5.2 Plans for Ecologically Designed Borrow Pit







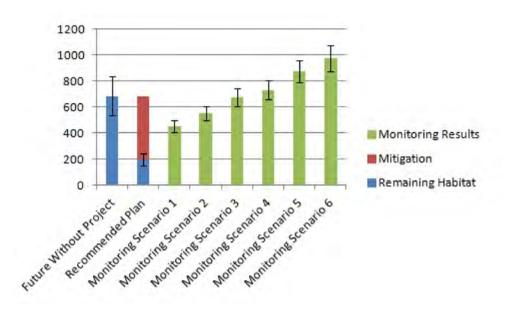




Figure: 7.1

Hyptothetical Adaptive Management Thresholds and Monitoring Scenarios