

Letter of Permission Notification

FILE NUMBER: MVM-2014-459 (RDM)

NOTICE DATE: January 16 , 2015 RESPOND BY: January 30, 2015

APPLICANT:

Oliver Doughtie 5111 Norich Avenue Memphis, Tennessee 38117

DESCRIPTION OF WORK: The applicant proposes to cross a chute of the L'Anguille River during low water using temporary timber mats to manage the timber on the island. If you have any comments or objections please respond by the date listed above.

PURPOSE: As stated by the applicant, the purpose is access for timber management.

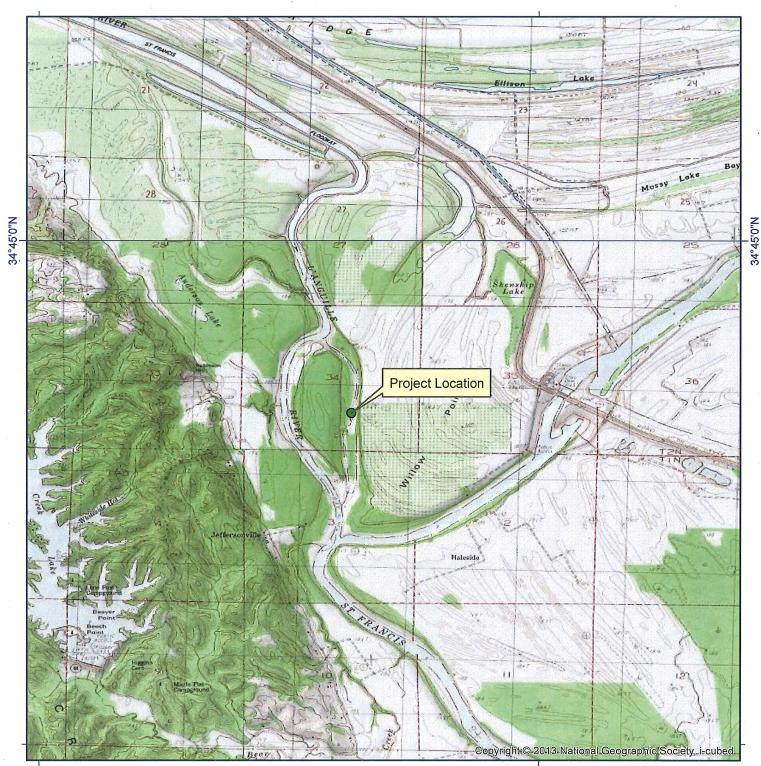
LOCATION: The project site is located in a chute of the L'Anguille River in Lee County, Arkansas at approximate River Mile 1 (as shown on the attached maps). The site is located in Section 34, Township 2N and Range 4E, at latitude 34.732881°N and longitude –90.668723°W on the La Grange, Arkansas 7.5-minute quadrangle map.

COMMENTS: To request additional information, please contact Damon McDermott at (901) 544-0732. The Corps may provide copies of all comments, (including name & address of those providing comments) to the applicant for consideration and response prior to a decision. Comments should be received by the expiration date listed above. Comments should be sent via mail or e-mail to the following address:

U.S. Army Corps of Engineers, Memphis District ATTN: Damon McDermott 167 N. Main Street, Room B-202 Memphis, Tennessee 38103-1894 Tel: (901) 544-0732 Fax: (901) 544-0211 e-mail: robert.d.mcdermott@usace.army.mil La Grange, AR 7.5 Minute Series Topographical Map

MVM-2014-459 (RDM)

Project Vacinity Map



Lee County, AR




1:42,000 _{0.6} 0.15 0.3 1.2 Miles 0.9

Legend USA Topo Maps

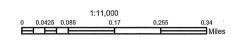


2009 National Agricultural Imagry Program Lee County, AR













Lee County, AR